Beaufort County Public Works Stormwater Infrastructure

Project Summary

Project Summary: Thomas Sumpter Street and Gator Lane

Activity: Routine/Preventive Maintenance


Completion: Nov-15

Narrative Description of Project:

Project improved 2,147 L.F. of drainage system. Dewatered and Bush hogged perimeter of ponds. Removed blockages from flowline and 125 L.F. by hand. Cleaned out 508 .F. of roadside ditch and 1,134 L.F. of channel. Jetted (3) crossline pipes, (4) driveway pipes, 40 L.F. of roadside pipe and 340 L.F. of channel pipe.

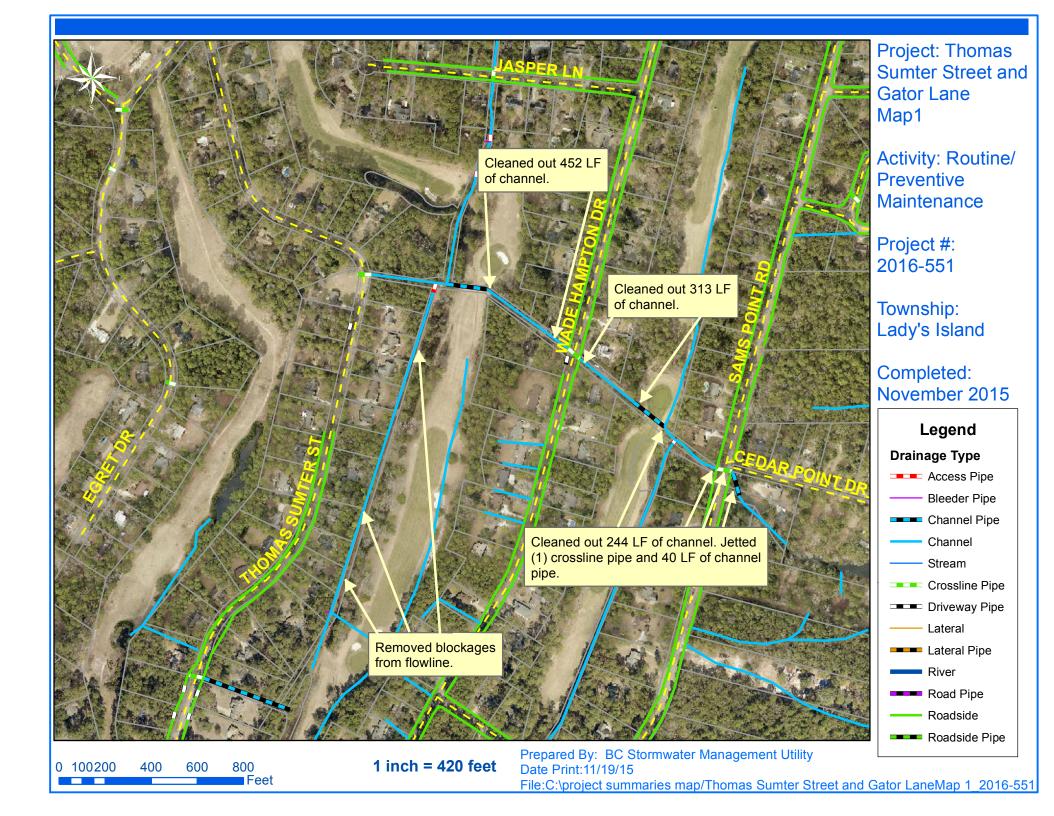
2016-551 / Thomas Sumpter St/Gator Lane	Labor	Labor	Equipment	Material	Contractor	Indirect	Tables
	Hours	Cost	Cost	Cost	Cost	Labor	Total Cost
AUDIT / Audit Project	0.5	\$11.75	\$0.00	\$0.00	\$0.00	\$6.62	\$18.36
CBH / Channel- bushhogged	30.0	\$692.68	\$278.38	\$53.12	\$0.00	\$452.30	\$1,476.48
CCO / Channel - cleaned out	80.0	\$1,758.00	\$283.67	\$59.89	\$0.00	\$1,123.20	\$3,224.76
CLPJT / Crossline Pipe - Jetted	11.0	\$251.68	\$47.74	\$43.96	\$0.00	\$163.35	\$506.73
CPJ / Channel Pipe - Jetted	5.0	\$114.40	\$21.70	\$21.98	\$0.00	\$74.25	\$232.33
DPJT / Driveway Pipe - Jetted	4.0	\$91.52	\$17.36	\$27.23	\$0.00	\$59.40	\$195.51
HAUL / Hauling	76.5	\$1,722.06	\$583.87	\$238.37	\$0.00	\$1,100.12	\$3,644.42
ONJV / Onsite Job Visit	49.0	\$1,497.06	\$173.86	\$79.90	\$0.00	\$1,234.00	\$2,984.82
PL / Project Layout	10.0	\$456.00	\$36.20	\$20.40	\$0.00	\$339.60	\$852.20
PM / Ponds - Maintenance	28.0	\$597.15	\$89.70	\$53.04	\$0.00	\$378.62	\$1,118.51
RB / Remove blockage from flowline	6.0	\$136.08	\$7.08	\$5.10	\$0.00	\$87.90	\$236.16
RSDCL / Roadside Ditch - Cleanout	26.0	\$561.06	\$146.42	\$16.44	\$0.00	\$356.10	\$1,080.02
SG / Shoot Grade	56.0	\$1,230.60	\$49.56	\$15.63	\$0.00	\$786.24	\$2,082.03
2016-551 / Thomas Sumpter St/Gator Lane	382.0	\$9,120.03	\$1,735.54	\$635.05	\$0.00	\$6,161.69	\$17,652.32
Sub Total							
Grand Total	382.0	\$9,120.03	\$1,735.54	\$635.05	\$0.00	\$6,161.69	\$17,652.32

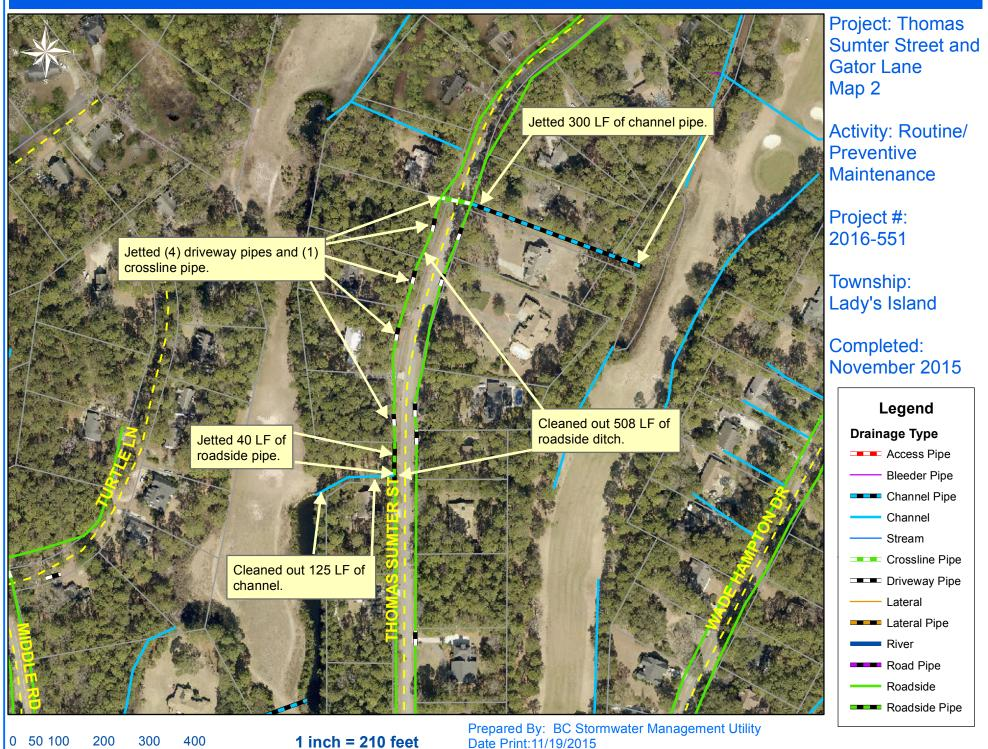






After





Feet

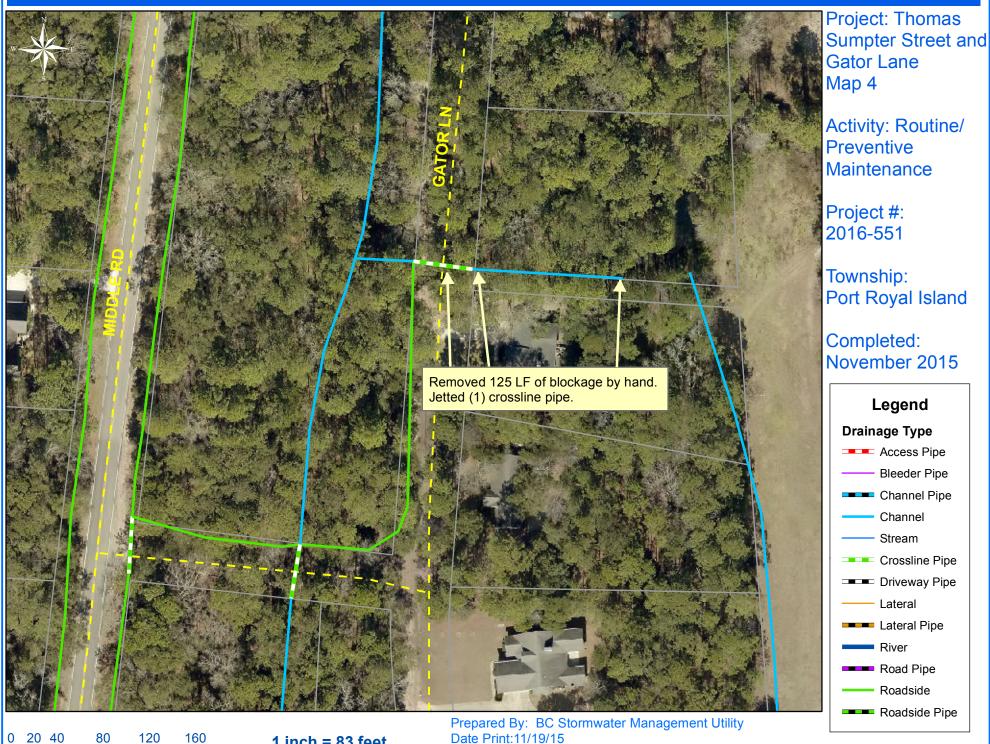
File:C:\project summaries map/Thomas Sumter Street and Gator Lane Map 2_2016-551



1 inch = 100 feet

Feet

File:C:\project summaries map/Thomas Sumter Street and Gator Lane Map 3_2016-551



1 inch = 83 feet

Feet

Date Print:11/19/15 File:C:\project summaries map/Thomas Sumpter Street and Gator Lane_Map 4_2016-551